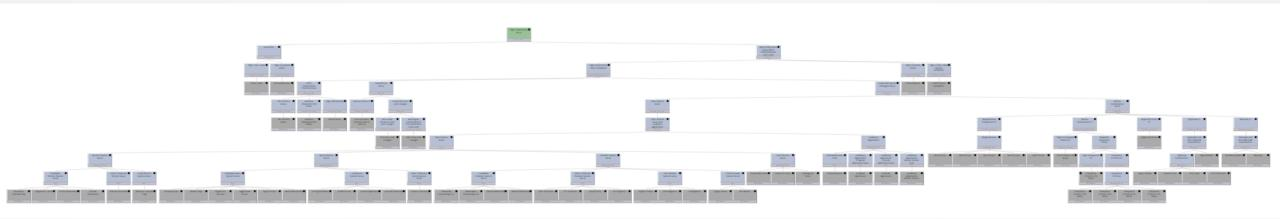
## **Conservation Mapping Group Update**

Presented by Michael Ritter, Washington Department of Fish and Wildlife

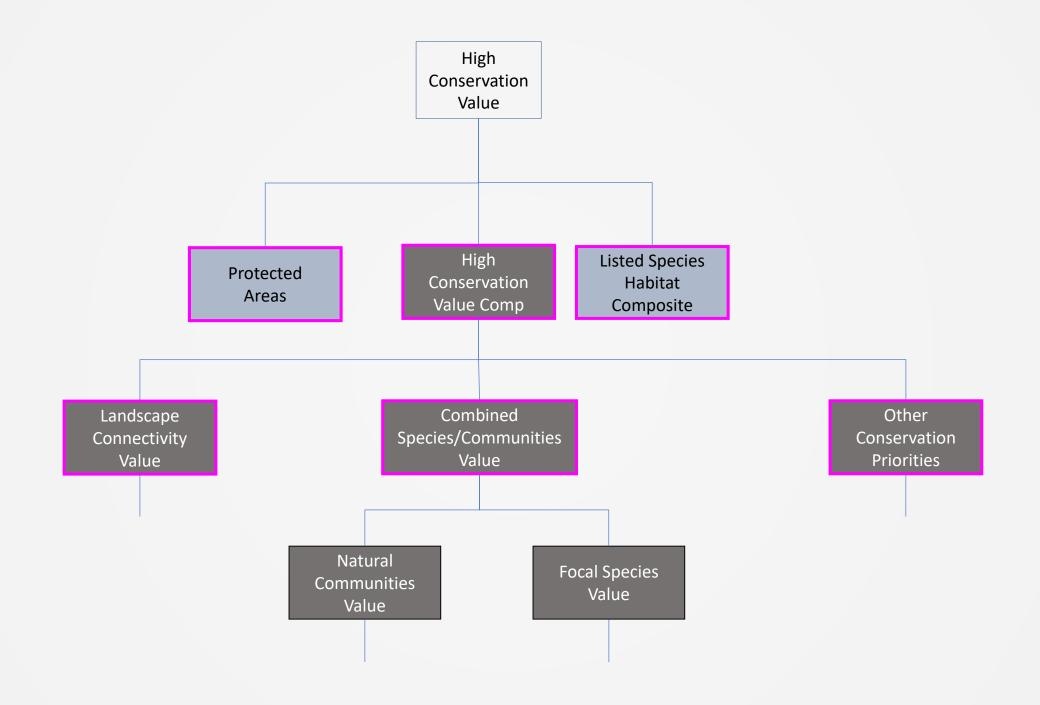
<u>Goal</u>: Produce a map that illustrates the <u>relative value</u> of conservation lands based on available spatial data.

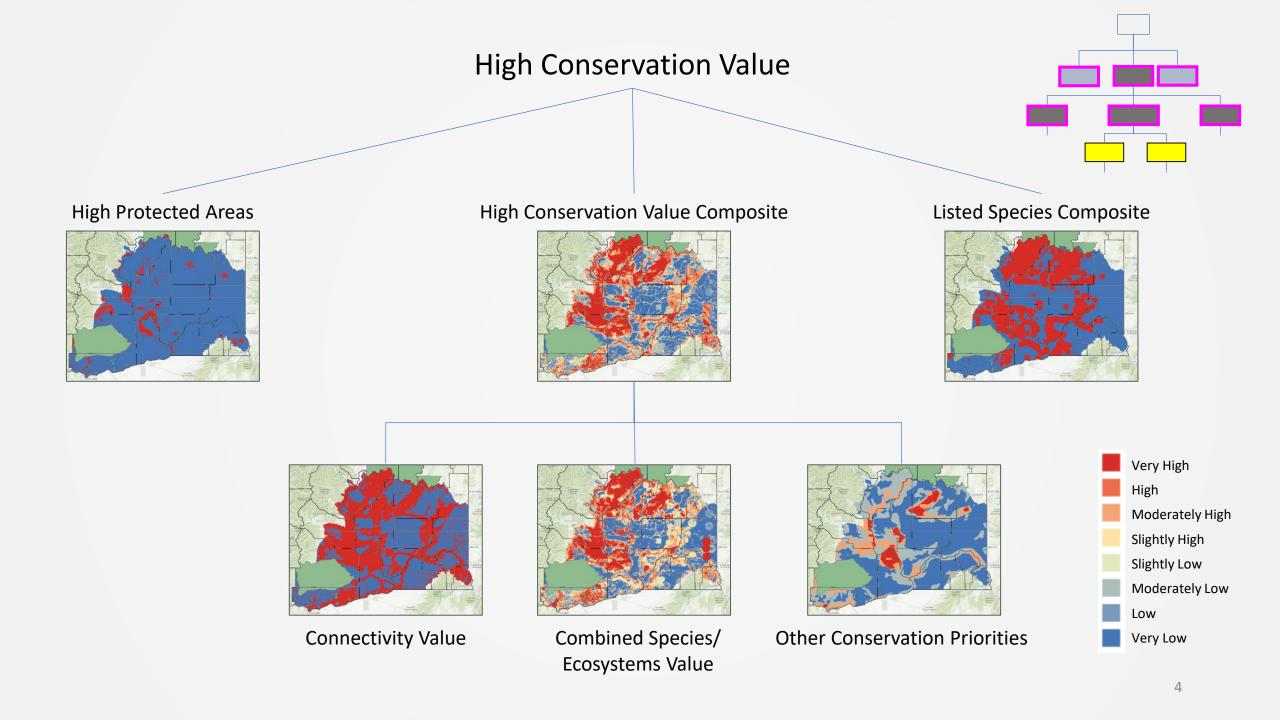


### Conservation Value Model Overview



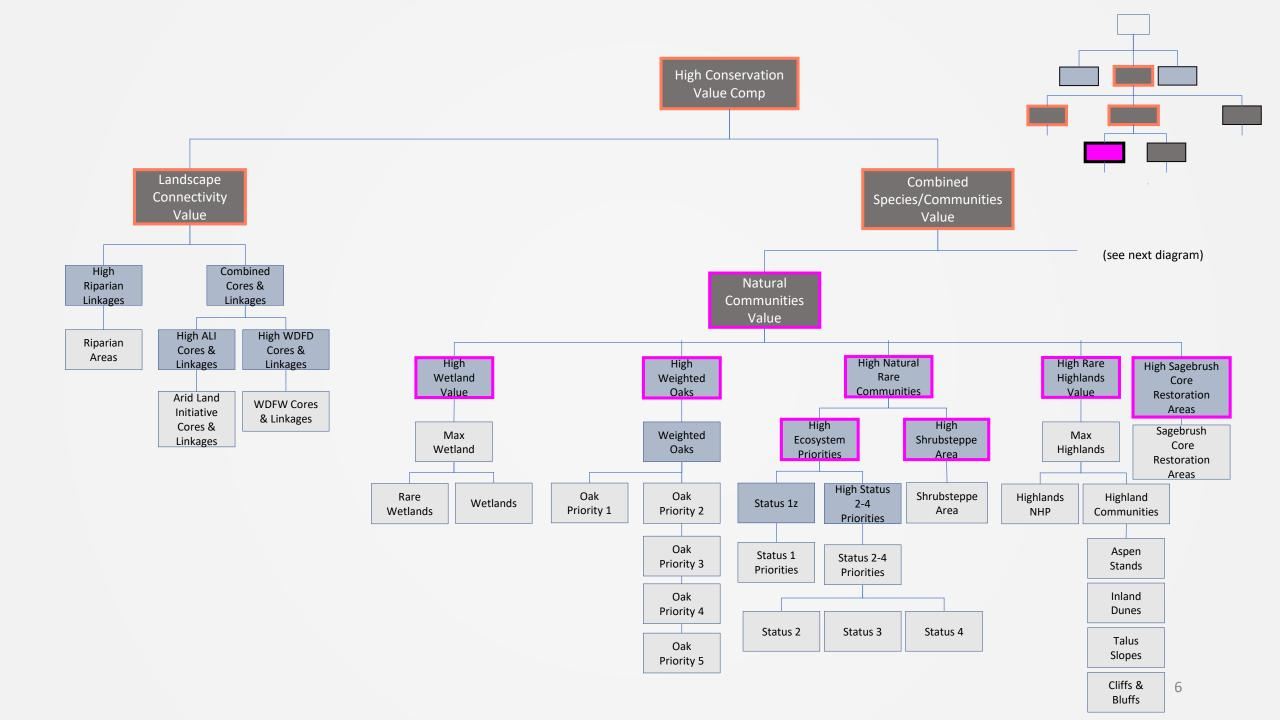
- 66 data inputs (some made by combining multiple data sources) (gray boxes)
- 54 intermediate maps (light blue boxes)

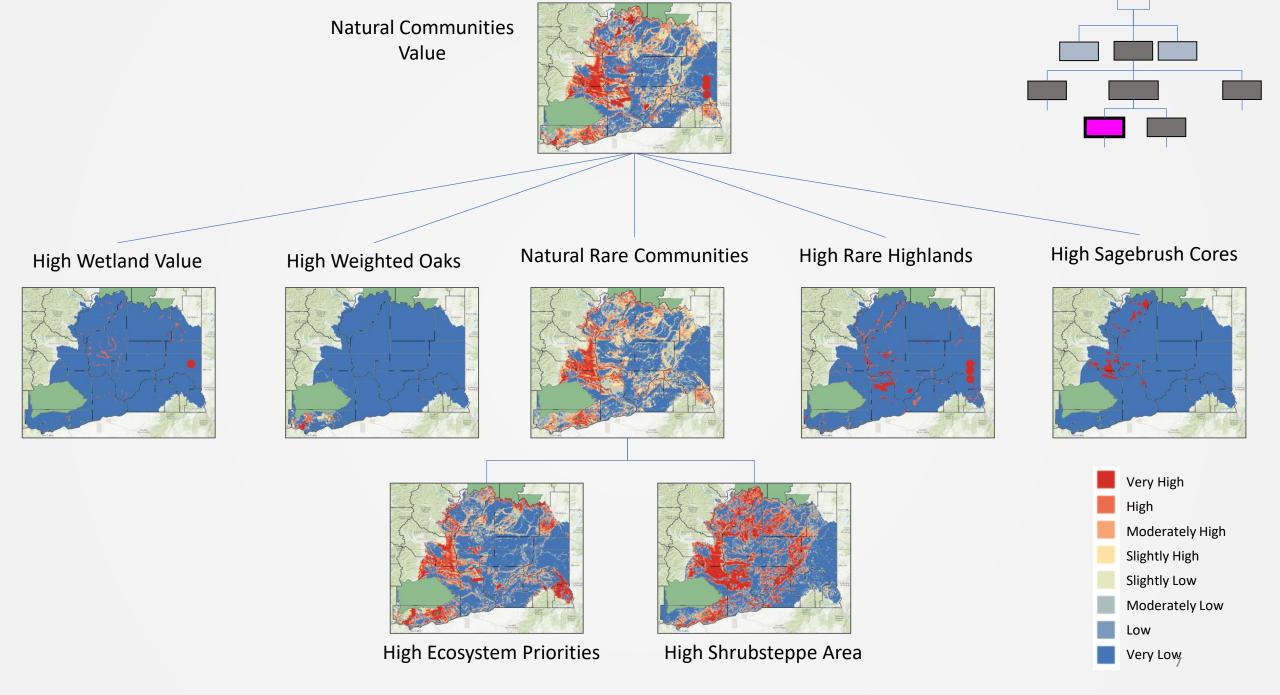




## **Natural Communities**



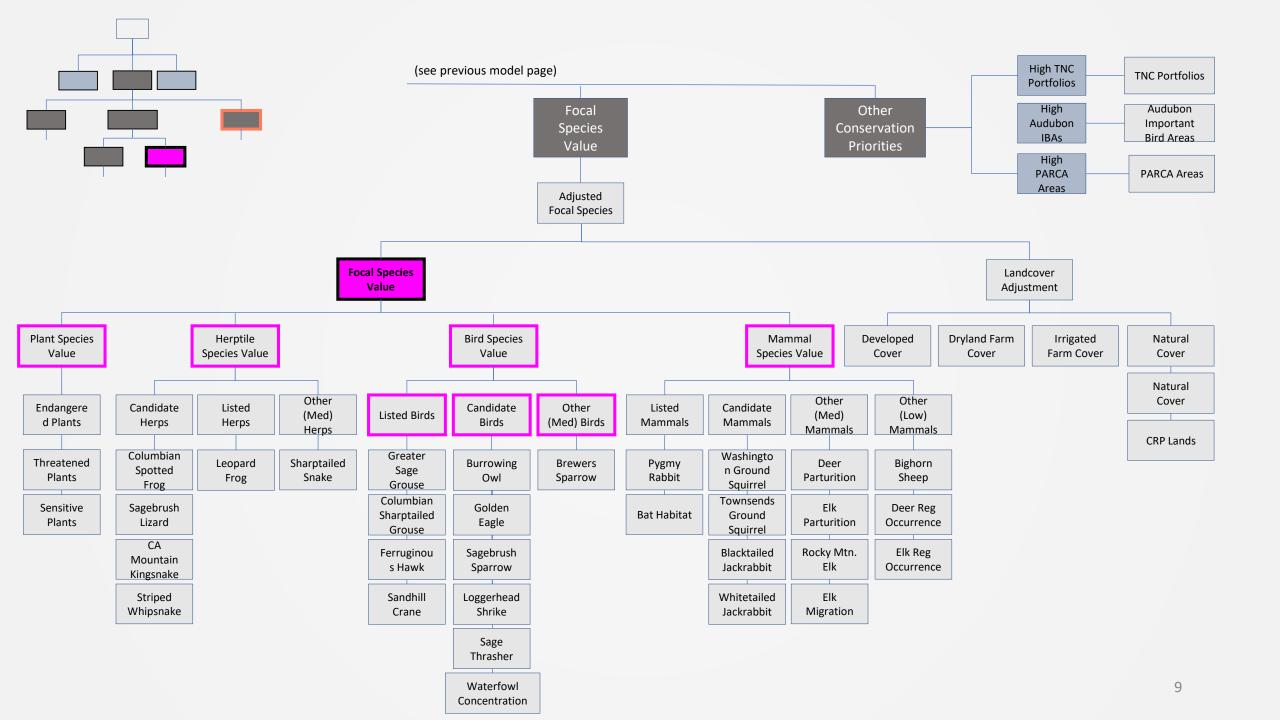


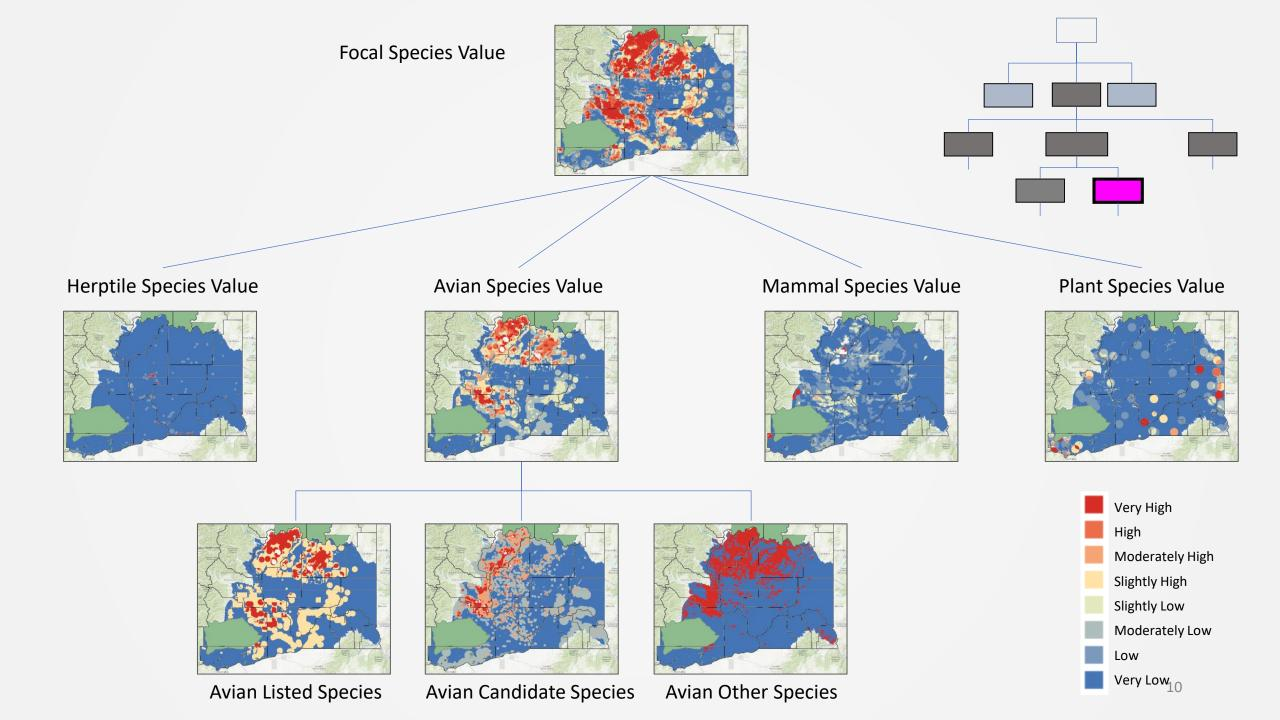




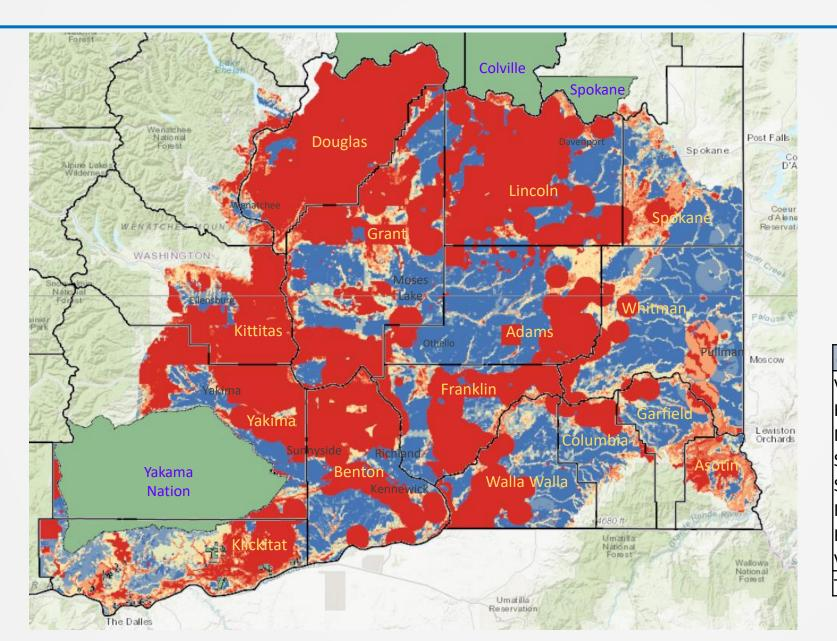
# Vertebrate Focal Species

ı	Listed Species	Candidate Species	Other Species of Interest (Med)	Other Species of Interest (Low)
	Mammals			
П	Pygmy Rabbit	Washington Ground Squirrel	Deer Parturition	Bighorn Sheep
31	Bat Habitat	Townsends Ground Squirrel	Elk Parturition	Deer Regular Occurrence
		Blacktailed Jackrabbit	Rocky Mountain Elk	Elk Regular Occurrence
		Whitetailed Jackrabbit	Elk Migration	
	Birds			
New York	Greater Sage Grouse	Burrowing Owl	Brewers Sparrow	
	Columbian Sharptailed Grou	Golden Eagle		
	Ferruginous Hawk	Sagebrush Sparrow		
	Sandhill Crane	Loggerhead Shrike		
ŝ		Sage Thrasher		
E		Waterfowl Concentrations		
	Herptiles			
7	Nothern Leopard Frog	Columbian Spotted Frog	Sharp-tailed Snake	
		Sagebrush Lizard		
7		California Mountain Kingsnake		
7		Striped Whipsnake		
4				





#### Conservation Value Review Draft

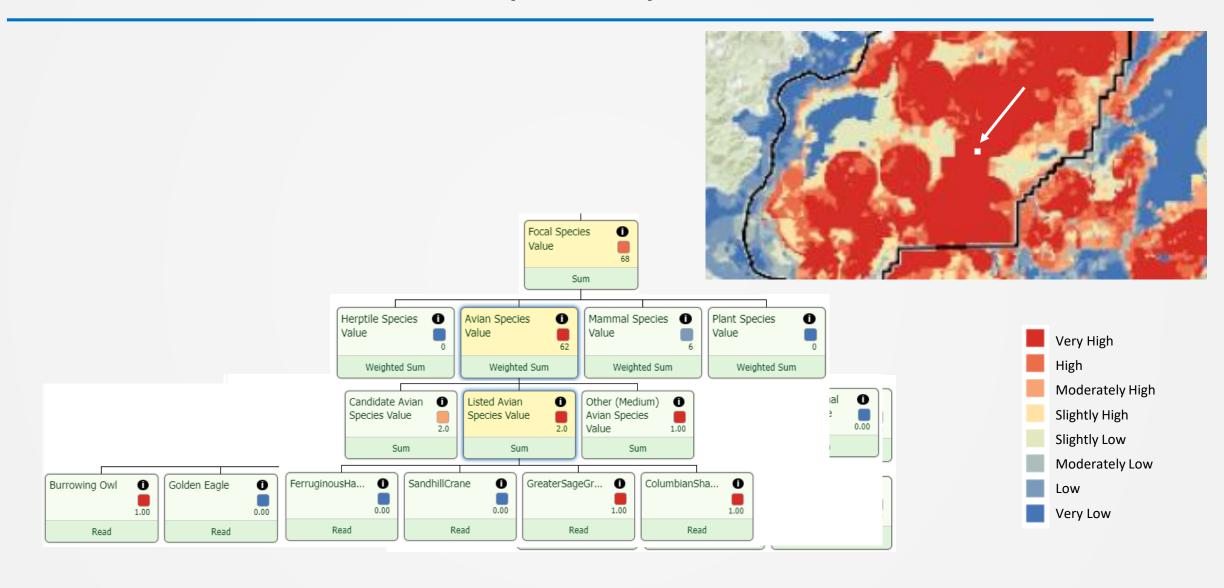


#### **Conservation Value**



Conservation Value	Acres	Percent
/ery High	6,988,191	49.07%
High	418,102	2.94%
Moderately High	641,176	4.50%
Slightly High	645,500	4.53%
Slightly Low	692,388	4.86%
Moderately Low	535,662	3.76%
_OW	805,253	5.65%
Very Low	3,515,748	24.69%
Totals	14,242,020	100.00%

# **Conservation Model Transparency**



## Next Steps

- Share with colleagues and others for review and comment
- Add a few more species
- Make final model refinements

